



23 APRIL 2020

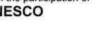
PRELIMINARY SATELLITE-DERIVED DAMAGE ASSESSMENT CENTRAL DIVISION, REPUBLIC OF FIJI

STATUS: No visible damage detected



With the participation of UNESCO

United Nations Educational, Scientific and Cultural Organization



FURTHER ACTION: NO IMPACT DETECTED / DISCONTINUE MONITORING

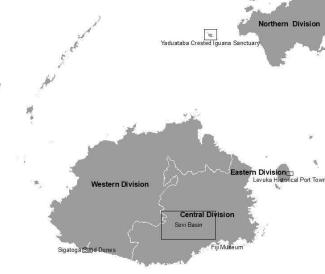






OVERVIEW / BASED ON AOIS ASSESSED





(4) Yaduataba Crested Iguana Sanctuary – no imagery



AREA OF INTEREST (AOI)

REGIONS

Date of assessment validity:

Impact and severity*:

• undetected

C limited impact potentially

Significant impact potentially

Potentially affected elements at risk (indicate all that are applicable):

buildings - residential

buildings - commercial/ industry

vulnerable structures (e.g. schools, hospitals, water, sanitation, power

□ internally displaced persons (IDP)

□ transportation network

agriculture

other: **Cultural Heritage Sites**

22 April 2020

Data sources:

(1) pre-event (reference) image: WorldView-2 / 28 January, 24 February and GeoEye-1 / 22 February 2020

(2) post-event images: GeoEye-1 / 11 April 2020, WorldView-1 / 15 A pril 2020 and WorldView-3 / 22 April 2020 Copyrights: 2020 DigitalGlobe Inc. Source: USGS/HDDS

(3) Baseline data

- Administrative boundaries: OCHA ROP
- UNESCO World Heritage sites and Tentative List sites data

* disclaimer (i.e. some assessments has yet to be validated with field-based information).







FIJI MUSEUM - SUVA CENTRAL CITY, REWA PROVINCE, FIJI : NO VISIBLE DAMAGE







GeoEye-1 / 22 February 2020




WorldView-1 / 15 APRIL 2020





SOVI BASIN PROTECTED AREA- VITI LEVU PROVINCE, FIJI : NO VISIBLE DAMAGE








SIGATOKA SAND DUNES – SIGATOKA, VITI LEVU PROVINCE, FIJI : NO VISIBLE DAMAGE





WorldView-2 / 24 FEBRUARY 2020





SUMMARY OF PRELIMINARY OBSERVATIONS AND FURTHER ACTIONS

Date of assessment validity: 23 April 2020

Preliminary observations, impact and severity *:

- No visible structural damage to the Fiji Museum on Central Suva City as of 15 April 2020;
- No deforestation or major floods/inundations within the cloud-free visible area in the Sovi Basin Protected Area as of 11 April 2020.
- No coastal erosion or sand dune volume degradation within the cloud-free area of the Sigatoka Sand Dunes as of 22 April 2020.

Further/ anticipated actions from UNOSAT:

• no impact detected/ discontinue monitoring over specific AOI

🔿 potential impact detected 🛛 🗖 contin

 \square continue monitoring over specific



 \Box full assessment to be conducted

more data and/ or information needed to confirm impact severity on

 Continue monitoring other areas of interest until images are available.



Palais des Nations, CH-1211 Geneva 10, Switzerland Maps: http://www.unitar.org/ma Email: ps Operations: unosat@unitar.org 24/7 hotline: +41 22 767 4020 + 41 75 411 4998

* disclaimer (i.e. assessment has yet to be validated with field-based information)