





22 APRIL 2020

PRELIMINARY AGRICULTURE DAMAGE ASSESSMENT KADAVU ISLAND, FIJI

STATUS: EVIDENCES OF DAMAGED BUILDING DETECTED

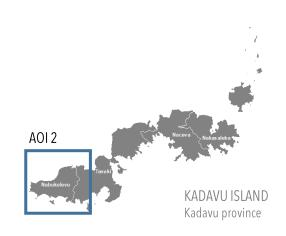
FURTHER ACTION(S): CONTINUE MONITORING





OVERVIEW / BASED ON AOIs ASSESSED





Impact and severity*: O undetected O limited impact potentially detected o significant impact potentially detected
Potentially affected elements at risk (indicate all that are applicable):
✓ buildings – residential
✓ buildings - commercial/industry
vulnerable structures (e.g. schools, hospitals, water, sanitation, power stations, etc.)
\square internally displaced persons (IDP) camps
✓ transportation network
✓ agriculture
□ other:

Date of assessment validity:

Data sources:

22 April 2020

- (1) pre-event (reference) image:
- ESRI base map
- (2) post-event images:
- Pleiades, 12 April 2020, CNES (2020), distribution Airbus DS
- (3) baseline data
- Administrative boundaries: OCHA ROP
- Land cover: Secretariat of the Pacific Community (SPC)

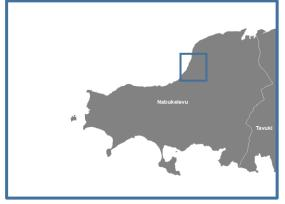



* disclaimer (i.e. assessment has yet to be validated with field-based information)



AOI 2 NABUKELEVU DISTRICT KADAVU PROVICNE, FIJI : DAMAGED CULTIVATED LAND









ESRI Base Map

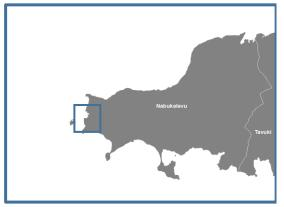
Pleiades / 12 APRIL 2020





AOI 2 NABUKELEVU DISTRICT KADAVU PROVICNE, FIJI: DAMAGED COCONUT PLANTATION









ESRI Base Map

Pleiades / 12 APRIL 2020




UNOSOT

AOI 2 NABUKELEVU DISTRICT KADAVU PROVICNE, FIJI: DAMAGED COCONUT PLANTATION









ESRI Base Map

Pleiades / 12 APRIL 2020





AOI 2 TAVUKI DISTRICT KADAVU PROVICNE, FIJI: DAMAGED COCONUT PLANTATION









ESRI Base Map

Pleiades / 12 APRIL 2020

PRELIMINARY AGRICULTURE DAMAGE ASSESSMENT REPORT IN KADAVU ISLAND, FIJI- 22 APRIL 2020

SUMMARY OF PRELIMINARY OBSERVATIONS AND FURTHER ACTIONS

Date of assessment validity: 22 APRIL 2020

Preliminary observations, impact and severity *:

- Clouds cover parts of agricultural plantations Northeast of Kadavu Island (Fiji) as of 12 April 2020;
- Damaged plantations have been observed in Nabukelevu and Tavuki districts, Kadavu Island (Fiji) as of 12 April 2020.

Further/ anticipated actions from UNOSAT:

 no impact detected/discontinue monitoring over specific Al
--

☐ full assessment to be conducted

O more data and/or information needed to confirm impact severity



Palais des Nations, CH-1211 Geneva 10, Switzerland

 Maps:
 http://www.unitar.org/maps

 Email:
 unosat@unitar.org

 Operations:
 +41 22 767 4020

 24/7 hotline:
 + 41 75 411 4998

^{*} disclaimer (i.e. assessment has yet to be validated with field-based information)