


18 March 2024

## PRELIMINARY SATELLITE-FLOOD ASSESSMENT REPORT

Maputo, Praia De Bilene in Gaza Province and Cidade De Inhambane, Mozambique

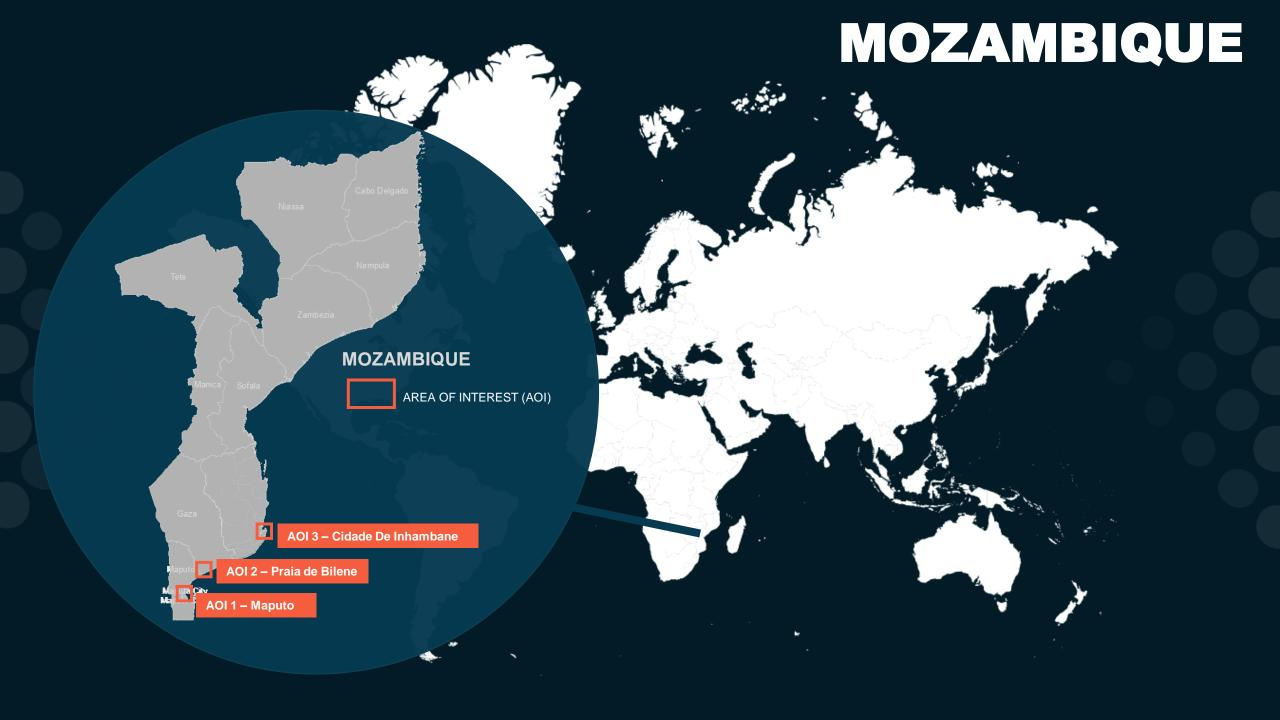


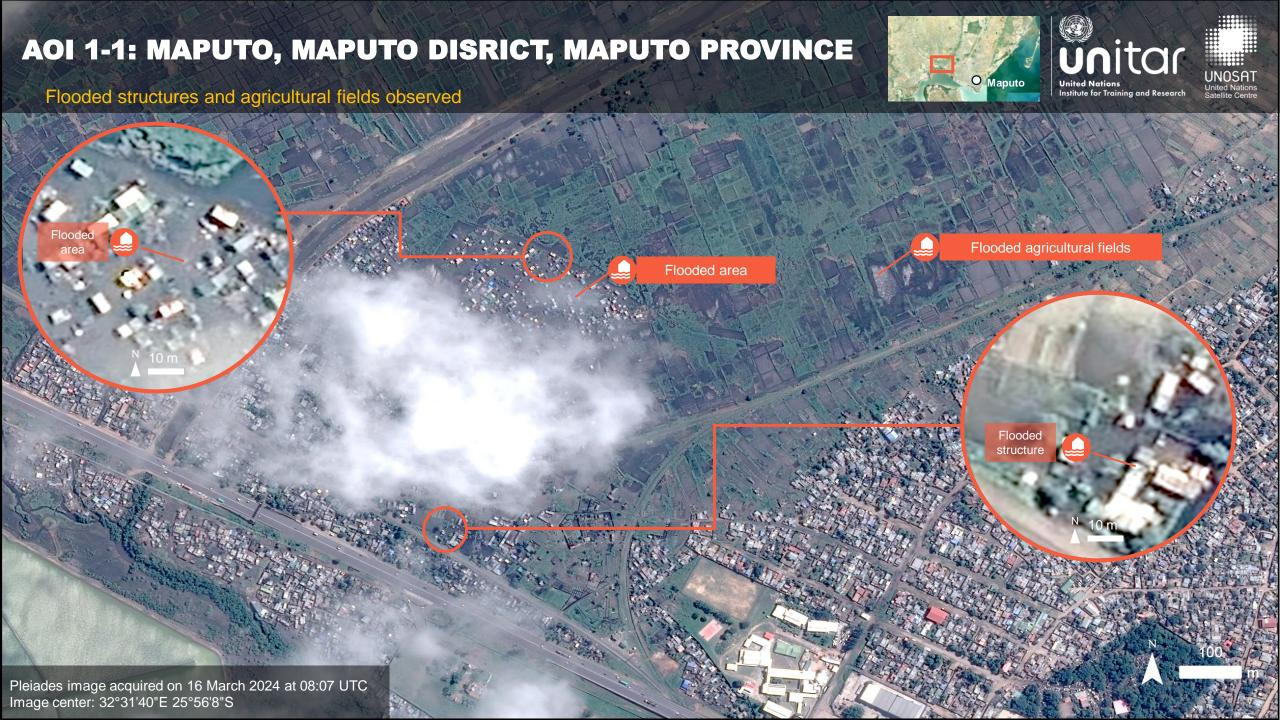
Status: Flood and standing flood water observed in Maputo City, Mozambique

Further action(s): continue monitoring









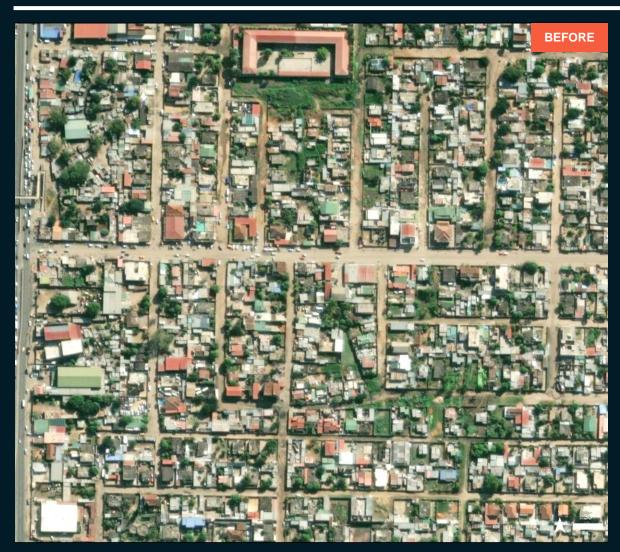
#### **AOI 1-2: MAPUTO, MAPUTO DISTRICT, MAPUTO PROVINCE**

Image center: 33°14'19"E 25°16'54"S





**Flooded structures observed** 

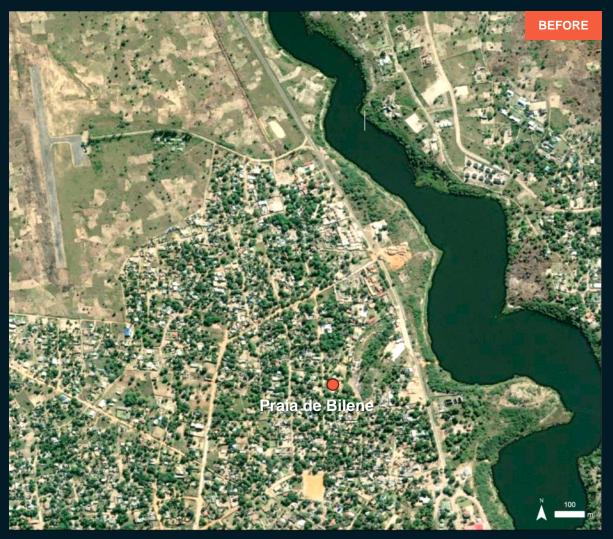


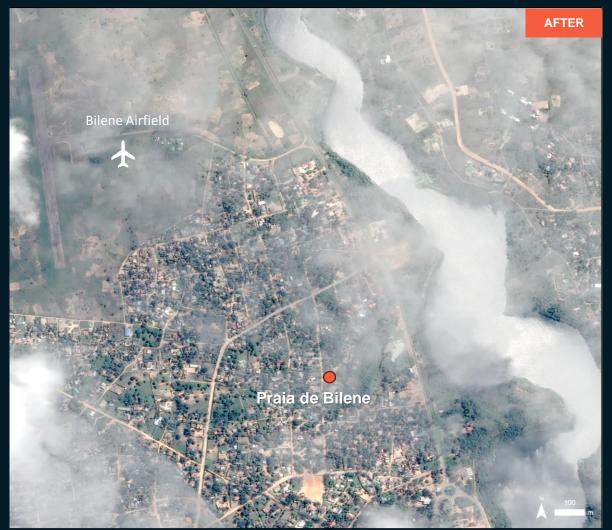


### AOI 2: PRAIA DE BILENE, BILENE DISTRICT, GAZA PROVINCE



#### No major flood observed





ESRI Basemap

Pleiades / 16 March 2024

# AOI 3-1: CIDADE DE INHAMBANE, CIDADE DE INHAMBANE DISTRICT, INHAMBANE PROVINCE

Image center: 35°23'09"E 23°52'11"S





No major flood and no damage observed





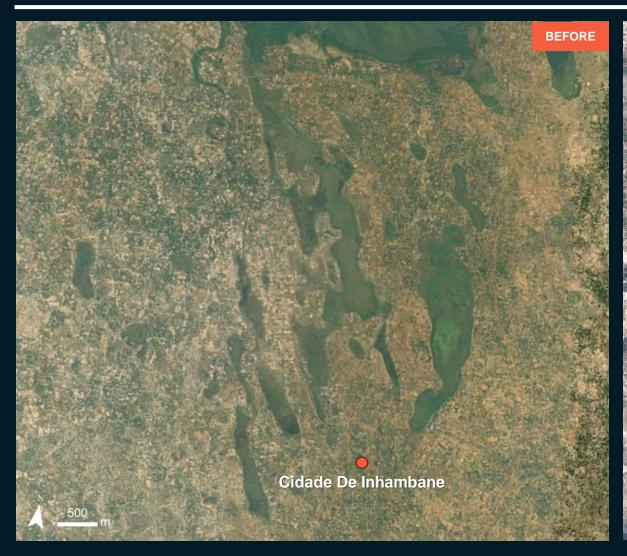
# AOI 3-2: CIDADE DE INHAMBANE, CIDADE DE INHAMBANE DISTRICT, INHAMBANE PROVINCE


Image center: 35°28'32"E 23°53'51"S





No major flood observed





### **SUMMARY OF FINDINGS**



- Flooded structures were observed in Maputo City, Maputo District, Maputo Province, as of 16 March 2024.
- No major flood and no damaged structure observed in inhabited areas of Praia De Bilene, Bilene District, Gaza Province as of 16 March 2024;
- No major flood and no damaged structure observed in the inhabited areas and areas around major water bodiesof Cidade De Inhambane, Cidade De Inhambane District, Inhambane Province as of 18 March 2024.

NOTE: This is a preliminary analysis and has not yet been validated in the field.

## **COPYRIGHTS AND SOURCES**



#### Data sources:

(1) Satellite Data (Post): Pleiades

Imagery Dates: 15 March 2024, 16 March 2024, 18 March 2024

Resolution: 50 cm

Copyright: © CNES 2024

Source: Airbus Defence and Space

(2) ESRI Basemap

(3) Ancillary data

Boundary data: Mozambique INE (Instituto Nacional de Estatistica) http://www.ine.gov.mz/ Census 2007 data from WFP Geonode, cleaned by UN OCHA ROSEA. Maputo City districts added from SALB boundaries by OCHA.

Waterways: OpenStreetMap
Populated place: OpenStreetMap

Analysis: United Nations Satellite Centre (UNOSAT)
Production: United Nations Satellite Centre (UNOSAT)







**UNOSAT**, United Nations Institute for Training and Research (UNITAR)
7 bis, Avenue de la Paix, CH-1202 Geneva 2, Switzerland

T +41 22 917 4720 E unosat@unitar.org www.unosat.org