



7 Nov. 2023

PRELIMINARY SATELLITE-DERIVED DAMAGE ASSESSMENT JAJARKOT EARTHQUAKE (3 Nov 2023, M 5.7)



Kuse, Barekot and Bheri Municipalities, Jajarkot District, Karnali Province, Nepal

₹ Further action(s): Full assessment to be conducted







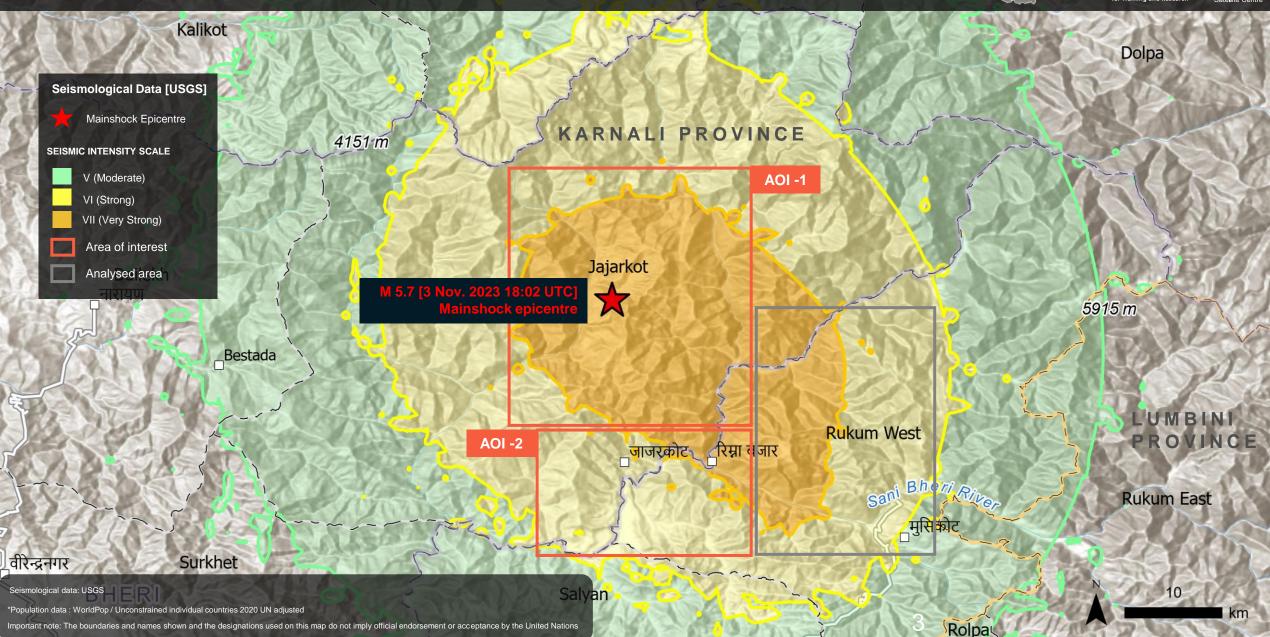


M 5.7 JAJARKOT EARTHQUAKES, NEPAL OF 3 NOVEMBER 2023 (18:02 UTC)









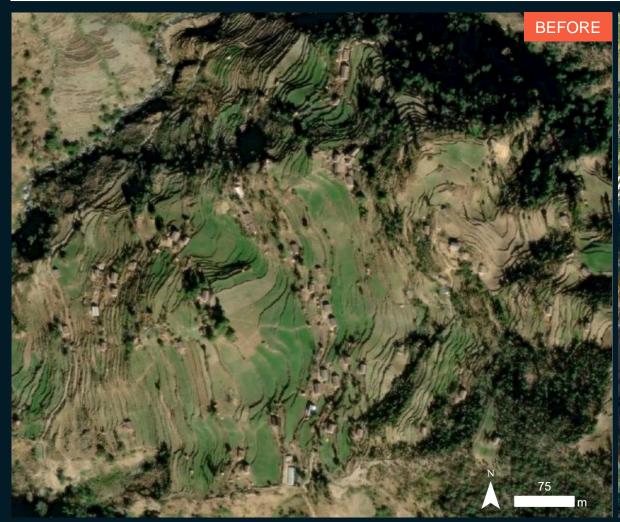
AOI 1 – 1 Kuse Municipality, Jajarkot District, Karnali Province

Image center: 82°11'53"E 28°51'30"N





No major damage



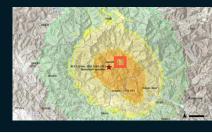


Worldview-2 / 04 December 2014

Jilin-1/5 November 2023


AOI 1 – 2 Kuse Municipality, Jajarkot District, Karnali Province

Image center: 82°17'19"E 28°51'27"N





Landslide observed & no major damage





Worldview-3 / 03 November 2021

Jilin-1/5 November 2023

AOI 1 – 3 Kuse Municipality, Jajarkot District, Karnali Province

Image center: 82°17'41"E 28°51'43"N





Landslide observed & no major damage



Worldview-3 / 03 November 2021

Jilin-1/5 November 2023

AOI 1 – 4 Sepukhola Village, Barekot Municipality, Jajarkot District, Karnali Province

Image center: 82°17'23"E 28°52'54"N





No major damage



Worldview-3 / 3 November 2021

Jilin-1/5 November 2023

AOI 1 – 5 Barekot Municipality, Jajarkot District, Karnali Province

Image center: 82°15'1"E 28°56'41"N





Potentially damaged structure





Worldview-3 / 3 November 2021

Jilin-1/5 November 2023

AOI 2 – 1 Bheri Municipality, Jajarkot District, Karnali Province

Image center: 82°12'41"E 28°41'44"N





Potentially damaged structure





Worldview-2 / 01 March 2013

Pléiades / 6 November 2023

AOI 2 – 2 Bheri Municipality, Jajarkot District, Karnali Province

Image center: 82°10'41"E 28°37'58"N





No major damage



Worldview-2 / 01 March 2013

Pléiades / 6 November 2023

summary of findings



- No major damage to structures could be observed in Kuse, Barekot and Bheri Municipalities,
 Jajarkot District, Karnali Province as of 5 and 6 November 2023;
- Landslides observed in Kuse Municipality, Jajarkot District, Karnali Province as of 5 November 2023.

COPYRIGHTS & SOURCES



Data sources:

(1) Satellite Image (Post-event): Pléiades Acquisition date : 6 November 2023

Resolution: 50cm

Copyright: Includes Pleiades material © AIRBUS DS (2023)

Source: Airbus D&S

(2) Satellite Image (Post-event): Jilin-1

Resolution: 65 cm

Copyright: Chang Guang Satellite Technology Co., Ltd. Source: Chang Guang Satellite Technology Co., Ltd.

(CGSTL), Collaborated network on Disaster Data Response (CDDR), Aerospace Information Research Institute of the Chinese Academy of Sciences (AIR) and Open Disaster Data Chain of the Chinese Academy of Sciences (ODDC) Analysis: United Nations Satellite Centre (UNOSAT) Production: United Nations Satellite Centre (UNOSAT)

(3) Satellite Image (Pre-event): ESRI Basemap

(4) Ancillary data

Administrative boundaries: Survey Department of Nepal (http://ngiip.gov.np/index.php),

UN Resident Coordinators Office in Nepal (https://un.org.np/)

Populated place: OpenStreetMap

Analysis: United Nations Satellite Centre (UNOSAT)
Production: United Nations Satellite Centre (UNOSAT)

The boundaries and names shown, and the designations used on this map do not imply official endorsement or acceptance by the United Nations. The United Nations Satellite Centre - UNOSAT is not responsible for the misuse or misrepresentation of the map.



@UNITAR.unosat

in /UNOSAT





UNOSAT, United Nations Institute for Training and Research (UNITAR)7 bis, Avenue de la Paix, CH-1202 Geneva 2, Switzerland

T +41 22 917 4720 E unosat@unitar.org www.unosat.org