



02 November 2023

# PRELIMINARY SATELLITE-DERIVED DAMAGE ASSESSMENT

Acapulco town, Acapulco de Juárez Municipality, Guerrero State, Mexico

Status: Widespread damaged structures and affected road observed

¥
≡ Further action(s): continue monitoring

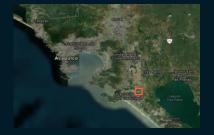






## AOI 1 – 1: Acapulco town, Acapulco de Juárez Municipality, Guerrero State

Image center: 99°47'49"W 16°47'58"N





Widespread damaged structures and flooded roads



WorldView-2 / 12 October 2023

WorldView-2 / 31 October 2023

# AOI 1 – 2: Acapulco town, Acapulco de Juárez Municipality, Guerrero State

Image center: 99°49'48"W 16°48'30"N





Widespread damaged structures and affected road



WorldView-2 / 12 October 2023

WorldView-2 / 31 October 2023

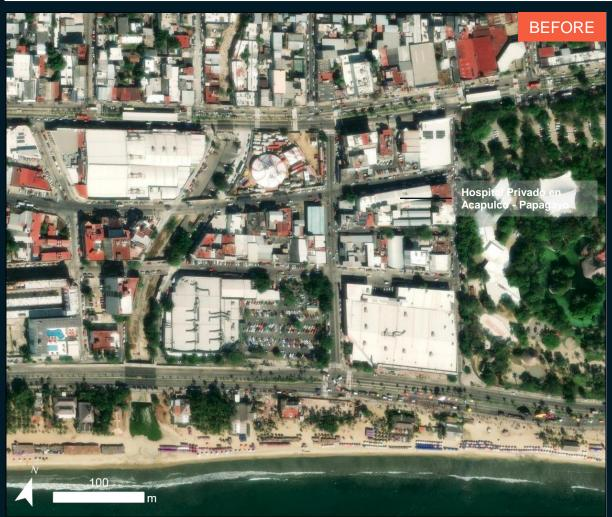
# AOI 1 – 3: Acapulco town, Acapulco de Juárez Municipality, Guerrero State

Image center: 99°53'30"W 16°51'31"N





Widespread damaged structures and flood evidence





GeoEye-1 / 6 January 2023

WorldView-2 / 31 October 2023

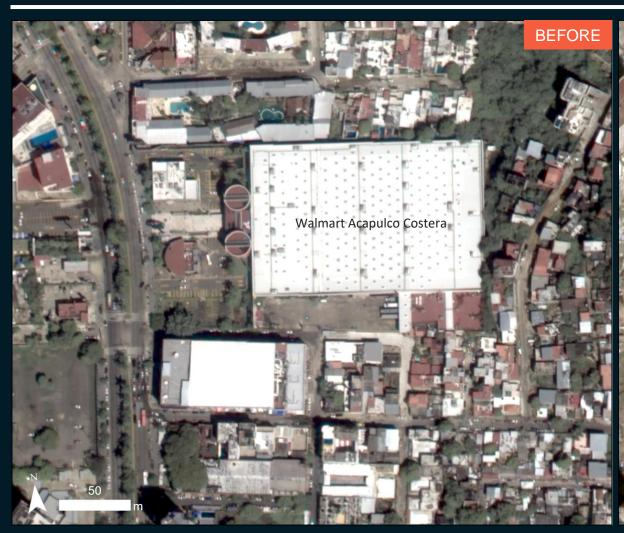
#### AOI 1 – 4: Acapulco town, Acapulco de Juárez Municipality, Guerrero State

Image center: 99°50'52"W 16°50'39"N





Widespread damaged structures





GeoEye-1 / 6 January 2023

WorldView-2 / 31 October 2023

# AOI 1 – 5: Acapulco town, Acapulco de Juárez Municipality, Guerrero State

Image center: 99°52'21"W 16°51'34"N





#### Damaged structures





GeoEye-1 / 6 January 2023

WorldView-2 / 31 October 2023

## AOI 1 – 6: Acapulco town, Acapulco de Juárez Municipality, Guerrero State

Image center: 99°49'21"W 16°53'47"N





#### Damaged structures



GeoEye-1 / 6 January 2023

WorldView-2 / 31 October 2023

## **SUMMARY OF FINDINGS**



- Widespread damaged structures observed in Acapulco town and along the shoreline of Acapulco Bay, Acapulco de Juárez Municipality, Guerrero State as of 31 October 2023;
- Flash flood affected road observed in Acapulco town and along the shoreline of Acapulco Bay, Acapulco de Juárez Municipality, Guerrero State as of 31 October 2023;
- Widespread affected vegetation observed in Acapulco town and along the shoreline of Acapulco Bay, Acapulco de Juárez Municipality, Guerrero State as of 31 October 2023.

## **COPYRIGHTS & SOURCES**



#### Data sources:

(1)

Satellite Image (Post-event): WorldView-2 Acquisition date: 31 October 2023, 17:19 UTC

Resolution: 50cm

Copyright: © (2023) DigitalGlobe, Inc.

Source: USGS / HDDS

(2)

Satellite Image (Pre-event): WorldView-2

Acquisition date: 12 October 2023, 17:16 UTC

Resolution: 50cm

Copyright: © (2023) DigitalGlobe, Inc.

Source: USGS / HDDS

Satellite Image (Pre-event): ESRI Basemap

#### (3) Ancillary data

Administrative boundaries: UNOCHA Populated place: OpenStreetMap

Waterway: OpenStreetMap

Analysis: United Nations Satellite Centre (UNOSAT)
Production: United Nations Satellite Centre (UNOSAT)



@UNITAR.unosat

in /UNOSAT





**UNOSAT**, United Nations Institute for Training and Research (UNITAR)
7 bis, Avenue de la Paix, CH-1202 Geneva 2, Switzerland

T +41 22 917 4720 E unosat@unitar.org www.unosat.org