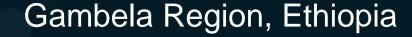
28 June 2023

# Preliminary Satellite Derived Flood Assessment



Status: Inundated agricultural area and affected road observed

Further action(s): continue monitoring











## **AOI 1 ABOBO VILLAGE, AGNEWAK, GAMBELA REGION**

Image center: 34°32'11"E o7°53'51" N







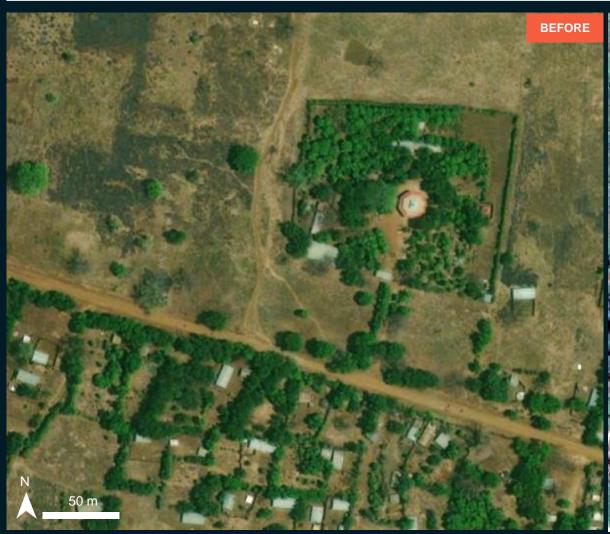
## **AOI 1.1 ABOBO VILLAGE, AGNEWAK, GAMBELA REGION**

Image center: 34°32'08"E 07°54'03"N





#### **Affected road**





## **AOI 1.2 ABOBO VILLAGE, AGNEWAK, GAMBELA REGION**

Image center: 34°32'39"E 07°53'51"N





### Inundated agricultural area and affected road





Pleiades / 21 June 2023

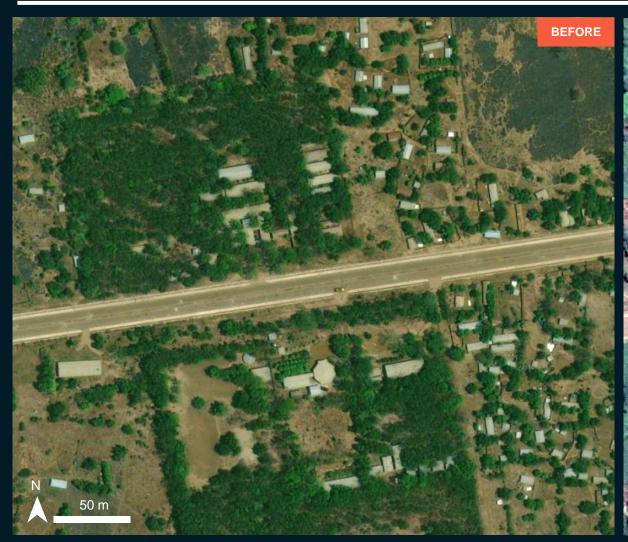
## AOI 1.3 ABOBO VILLAGE, AGNEWAK, GAMBELA REGION

Image center: 34°31'55"E 07°53'45"N





### Affected road





WorldView-2 / 26 March 2022

Pleiades / 21 June 2023

## **AOI 1.4 ABOBO VILLAGE, AGNEWAK, GAMBELA REGION**


Image center: 34°32'22"E 07°53'39"N





### No major damage





WorldView-2 / 26 March 2022 Pleiades / 21 June 2023

7

## summary of findings



- Inundated agricultural areas observed in the eastern part of Abobo village as of 21 June 2023;
- Widespread affected roads observed in Abobo village as of 21 June 2023;
- No major damage observed in the settlement zone of Abobo village as of 21 June 2023.

## **COPYRIGHTS AND SOURCES**



#### Data sources:

(1) Satellite Image (Post-event) Satellite Data (Post): Pleiades Imagery Dates: 21 June 2023

Resolution: 50 cm

Copyright: CNES (2023), distribution Airbus D&S

Source : Airbus D&S

(2) Satellite Image (Pre-event): Satellite Data (Pre): WorldView-2 Imagery Dates: 26 March 2022

Resolution: 50 cm

Copyright: 2022 Digital Globe

Source: ESRI Base map

(3) Ancillary data

Administrative boundaries: OCHA Regional Office for Southern

and Eastern Africa (ROSEA)

Analysis: United Nations Satellite Centre (UNOSAT)
Production: United Nations Satellite Centre (UNOSAT)









**UNOSAT,** United Nations Institute for Training and Research (UNITAR)
7 bis, Avenue de la Paix, CH-1202 Geneva 2, Switzerland

T +41 22 917 4720 E unosat@unitar.org www.unosat.org