





PRELIMINARY SATELLITE-DERIVED ASSESSMENT – OIL SPILL THREAT

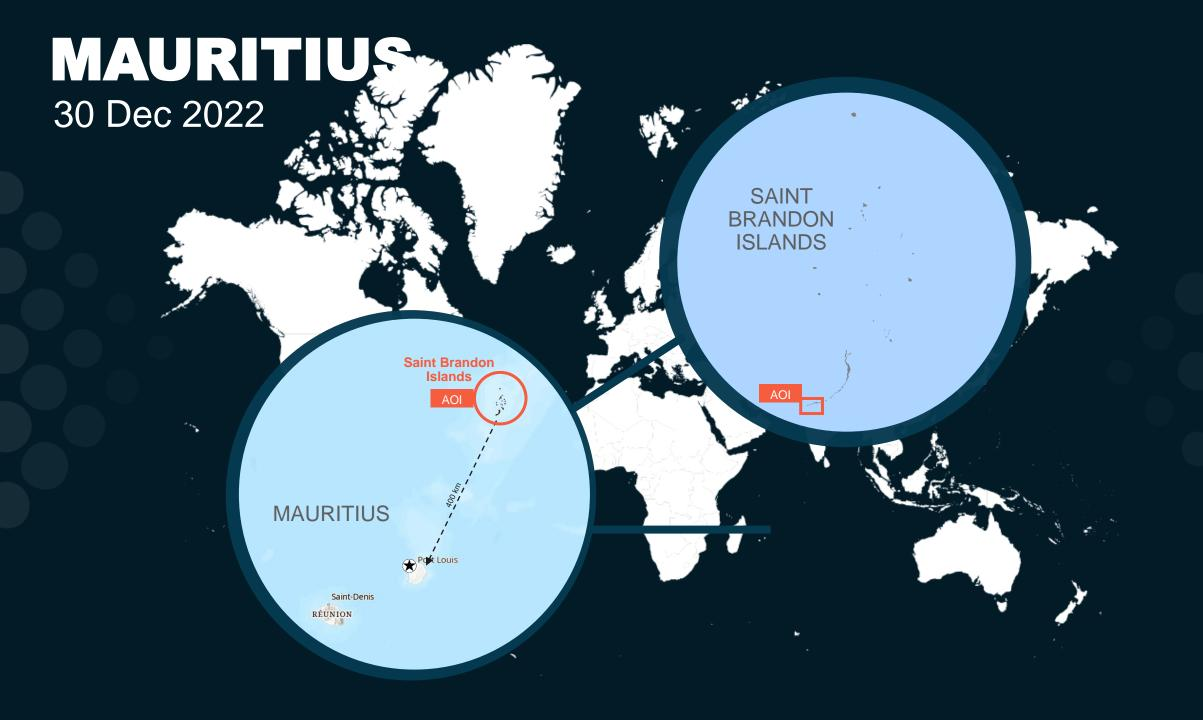


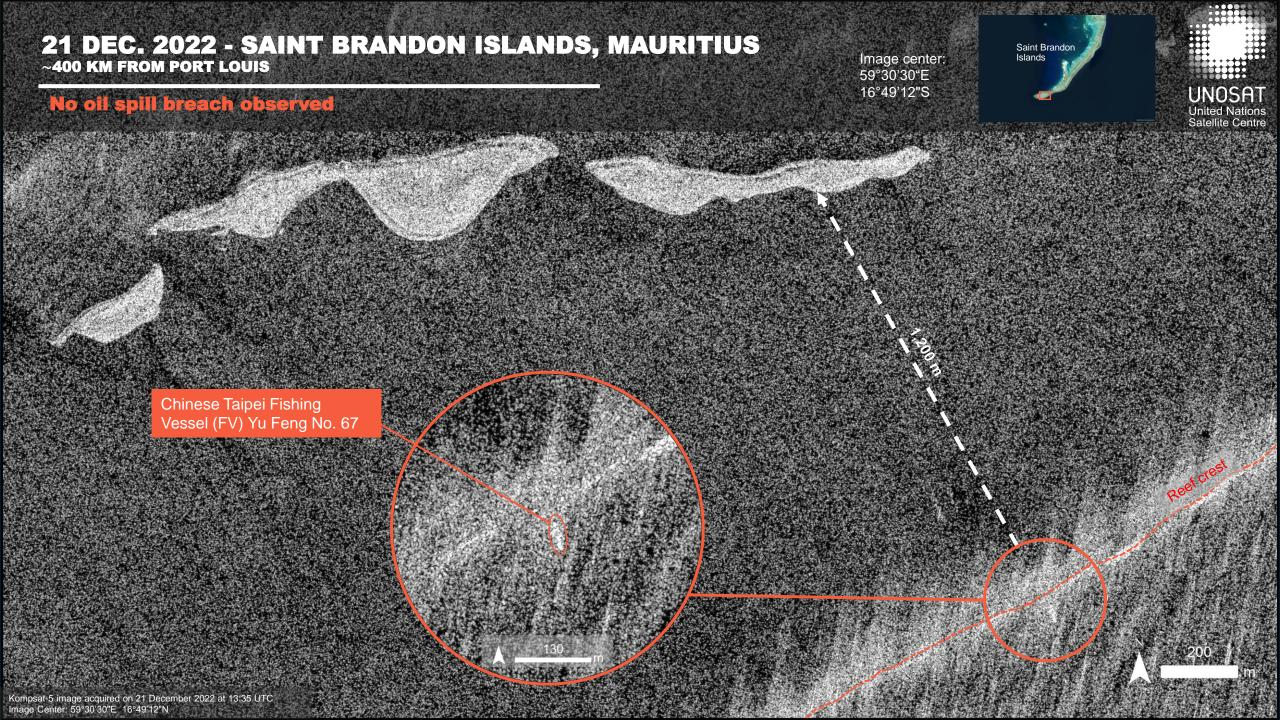
Saint Brandon Islands, Mauritius

Status: no oil spill breach observed

₹ Further action(s): continue monitoring







Grounded vessel observed at coordinates: 59°31'09" E 16°49'35" S

Image center: 59°30'30"E 16°49'12"S







No oil spill breach observed due to cloud shadows and rippled wave

Image center: 59°31'09"E 16°49'35"S

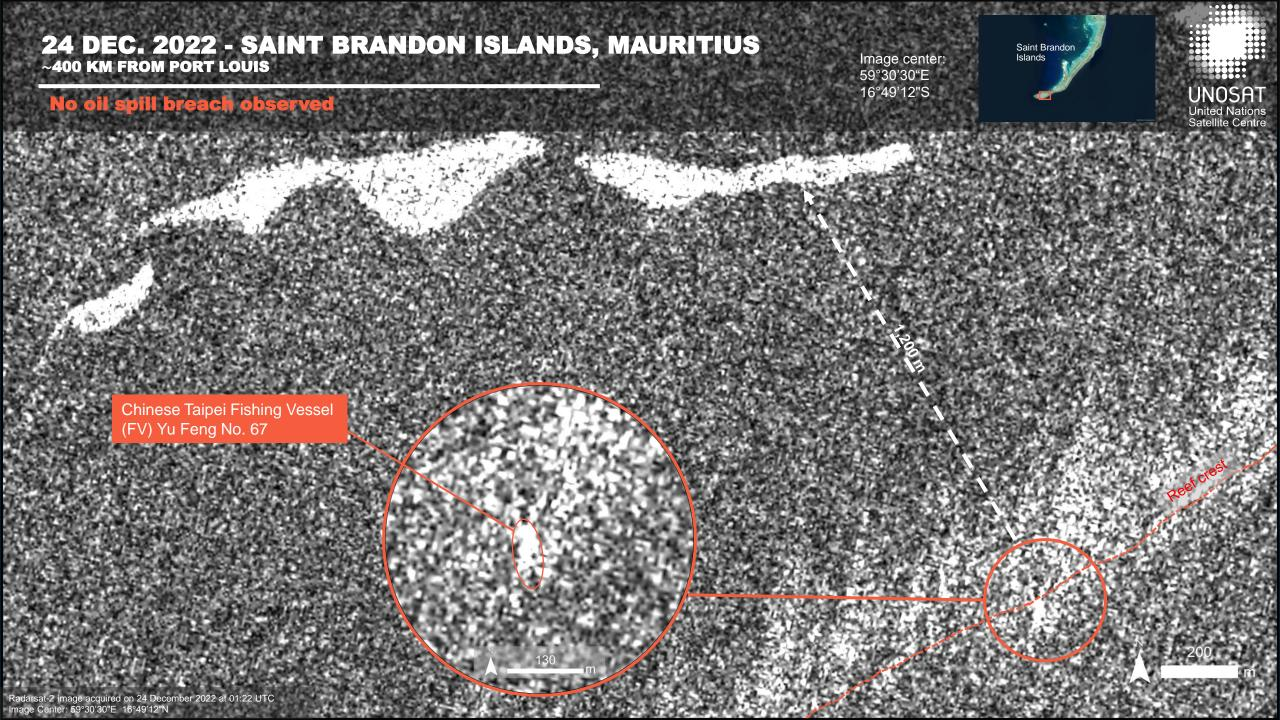




Chinese Taipei Fishing Vessel (FV) Yu Feng No. 67

Cloud shadow



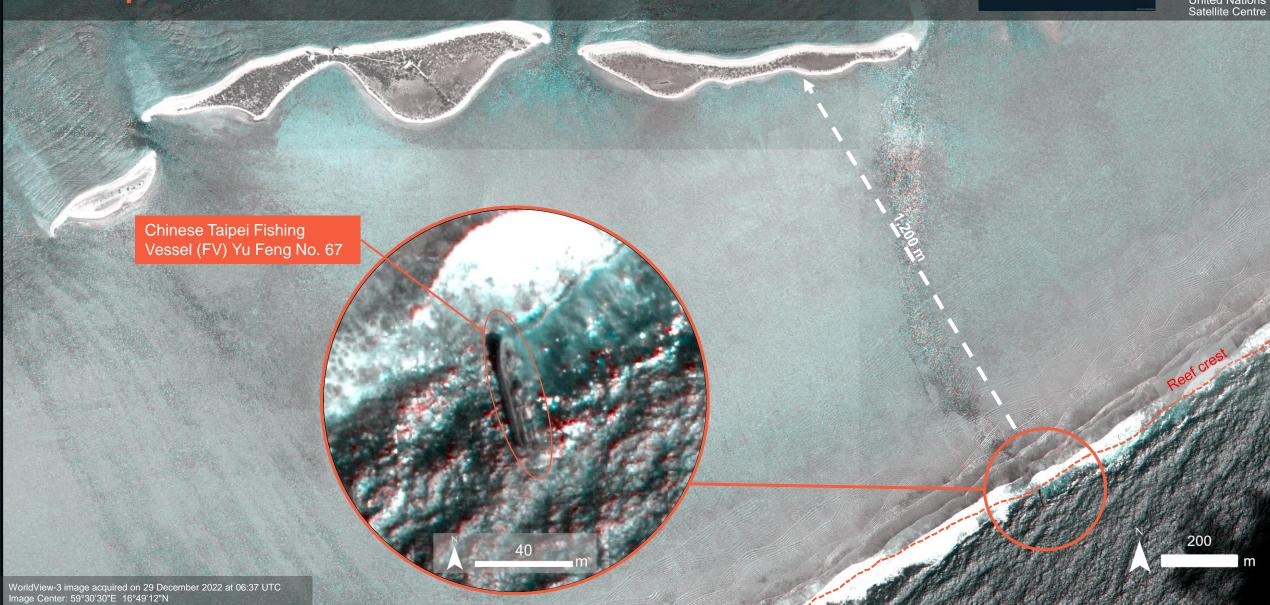



No oil spill breach observed

Image center: 59°30'30"E 16°49'12"S









No oil spill breach observed

Image center: 59°31'09"E 16°49'35"S





Chinese Taipei Fishing Vessel (FV) Yu Feng No. 67

200

m

TerraSAR-X image acquired on 29 December 2022 at 14:17 UTC Image Center: 59°30'30"E 16°49'12"N

SUMMARY OF FINDINGS AS OF 29 DECEMBER 2022



Chinese Taipei Vessel (FV) Yu Feng No. 67 observed as of 29 December 2022 at coordinates: 59°31'09" E 16°49'35" S.

Observations based on Kompsat-5 (VV) imagery acquired on 21 December 2022 at 13:35 UTC

No oil spill breach observed as of 21 December 2022.

Observations based on Pleiades imagery acquired on 23 December 2022 at 06:38 UTC

No oil spill breach observed as of 23 December 2022 due to cloud shadows and rippled waves.

Observations based on Radarsat-2 (VV) imagery acquired on 24 December 2022 at 01:22 UTC

No oil spill breach observed as of 24 December 2022.

Observations based on WorldView-3 & TerraSAR-X imagery acquired on 29 December 2022 at 06:37 & 14:17 UTC

No oil spill breach observed as of 29 December 2022 due to rippled waves.

COPYRIGHTS AND SOURCES



Data sources:

(1) Satellite Image (Post-event)

Satellite Data: WorldView-3

Imagery Dates: 29 December 2022 acquired at 06:37 UTC

Resolution: 40 cm

Copyright: © (2022) DigitalGlobe, Inc.

Source: USGS / HDDS

Satellite Data: TerraSAR-X

Imagery Dates: 29 December 2022 acquired at 14:17 UTC

Resolution: 3.5 m

Copyright: © DLR e.V. (2022), Distribution Airbus DS Geo GmbH

Source: DLR

Satellite Data: Radarsat-2

Imagery Dates: 24 December 2022 acquired at 01:22 UTC

Resolution: 6 m

Copyright: RADARSAT-2 Data and Products © MDA Geospatial Services Inc.

(2022) - All Rights Reserved. RADARSAT is an official mark of the Canadian

Space Agency Source: CSA

Satellite Data: Pleiades

Imagery Dates: 23 December 2022 acquired at 06:38 UTC

Resolution: 50 cm

Copyright: © CNES (2022), distribution by Airbus DS

Source: Airbus DS

Satellite Data: Kompsat-5

Imagery Dates: 21 December 2022 acquired at 13:35 UTC

Resolution: 1 m

Copyright: © KARI (2022) Source: KARI / KOMPSAT5

(2) Satellite Image (Pre-event)

ESRI Basemap

(3) Ancillary data

Administrative boundaries: UNOCHA

Road data: OpenStreetMap

Analysis: United Nations Satellite Centre (UNOSAT)
Production: United Nations Satellite Centre (UNOSAT)







UNOSAT, United Nations Institute for Training and Research (UNITAR)
7 bis, Avenue de la Paix, CH-1202 Geneva 2, Switzerland

T +41 22 917 4720 E unosat@unitar.org www.unosat.org